

**GENERAL NOTES** VERIFY ALL DIMENSIONS. DO NOT SCALE DRAWINGS. REPORT ANY DISCREPANCIES, DISCOVERED ERRORS, OR OMISSIONS TO THE LANDSCAPE ARCHITECT BEFORE PROCEEDING. IT IS ADVISED THAT CONTRACTORS CONTACT THE LANDSCAPE ARCHITECT PRIOR TO CONSTRUCTION TO ENSURE THE USE OF THE LATEST REVISED DRAWINGS. DRAWINGS AND SPECIFICATIONS ARE THE PROPERTY OF THE LANDSCAPE ARCHITECT. LEGEND -EXISTING WOOD BOARD FENCE -EXISTING TREES TO BE PRESERVED

-MINIMUM TREE

NUMBER KEY


VEGETATION
NUMBER KEY


PROTECTION ZONE

EXISTING TREES TO BE REMOVED

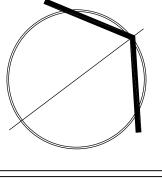
ESC FENCING AS PER

CIVIL DRAWINGS





It is the responsibility of the Contractor and/or Owner to ensure that the drawings with the latest revisions are used for construction.





STRYBOS BARRON KING
LANDSCAPE ARCHITECTURE

ROJECT

PROPOSED RESIDENTIAL DEVELOPMENT

CITY OF MISSISSAUGA

DRAWING TITLE.

EXISTING TREE INVENTORY AND PRESERVATION PLAN

DATE. OCTOBER 2023

DRAWN BY. SS

PROJECT No.

23-5887

DRAWING No.

CHECKED BY.

V100