


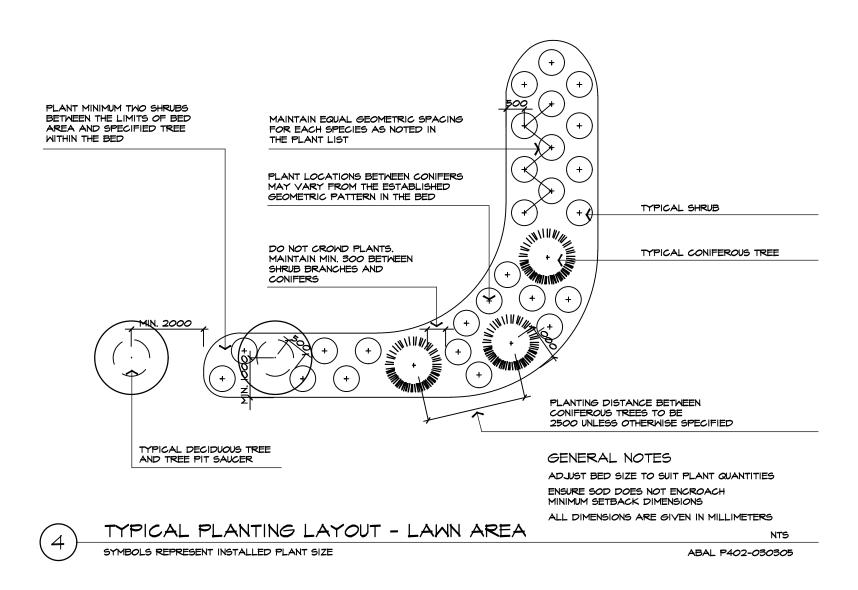
QUANTITY: SIX (6)

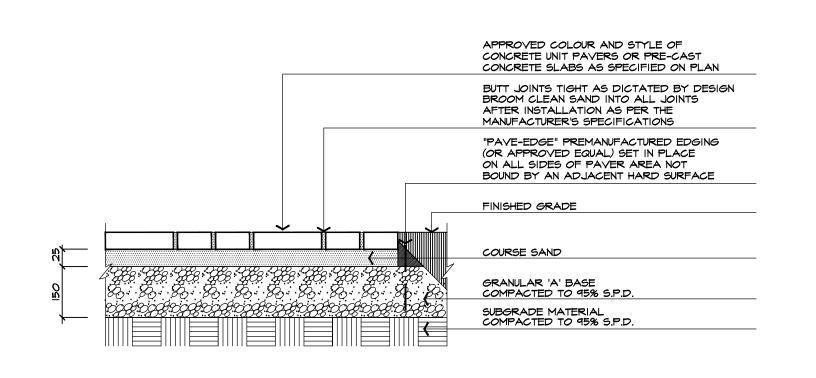


N.T.S.









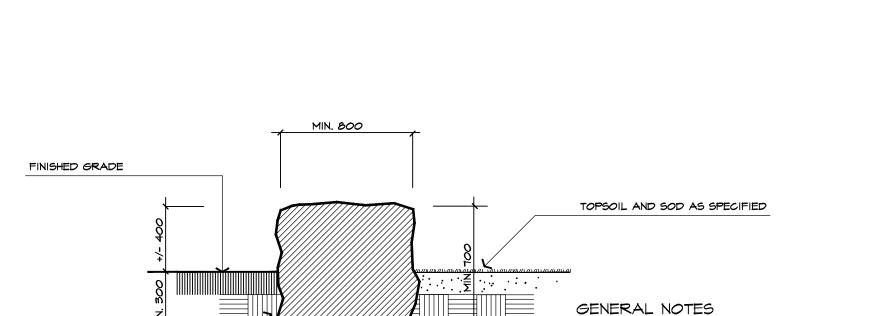
CONCRETE UNIT PAVER DETAIL

TYPICAL INSTALLATION

ROCKERY STONE TO BE SET MIN. 300 BELOW GRADE

AND TO BE STABLE

COMPACTED SUBGRADE



NTS

ABAL H301-070613

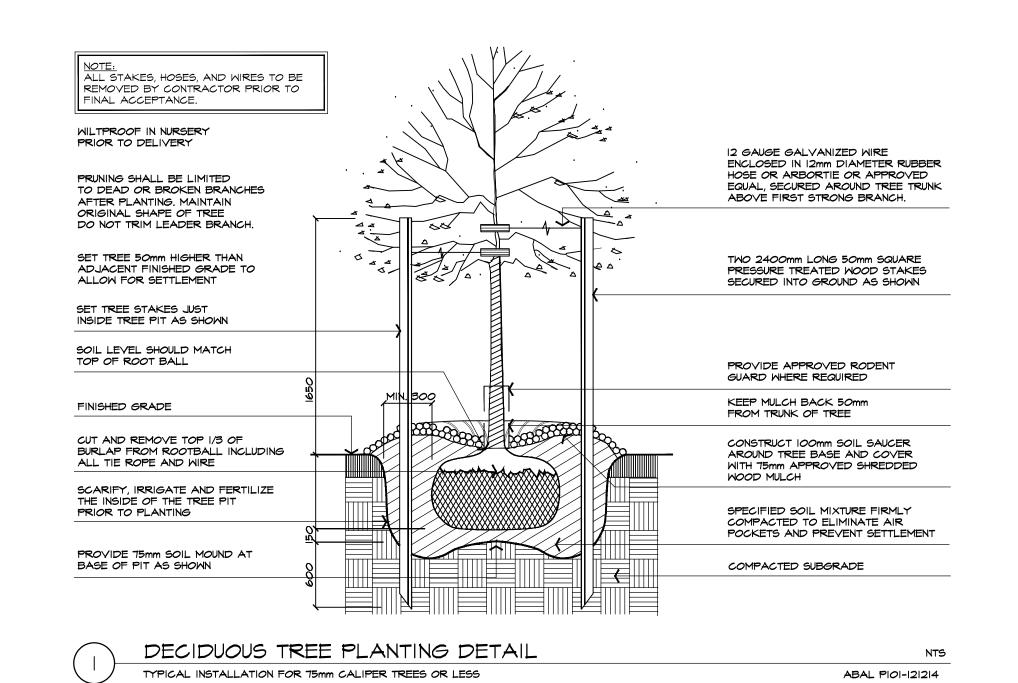
ROCKS TO BE ARMOURSTONE

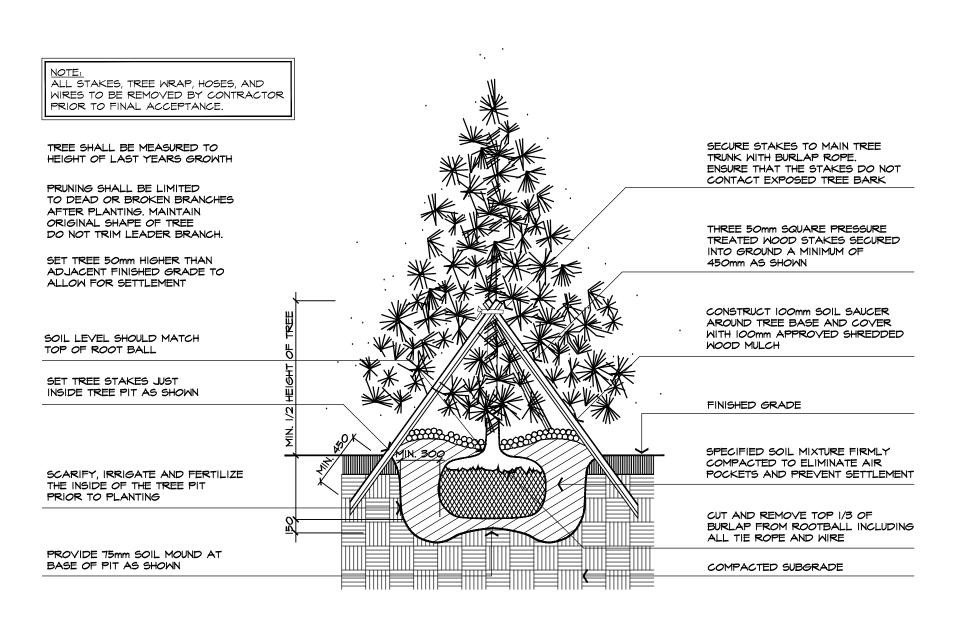
MIN. 800 WIDE X 1000 LONG X 700 HIGH NATURAL GREY COLOUR FROM LOCAL QUARRY

AS PER APPROVED SOURCE AND SAMPLE

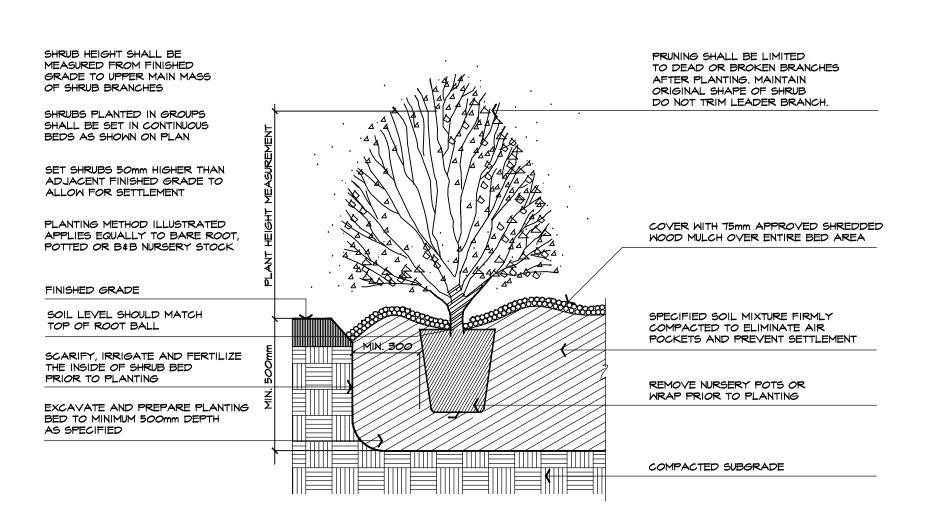
SET ROCKS WITH NATURAL FACE OUTWARD AND POSITION TO THE APPROVAL OF LANDSCAPE ARCHITECT



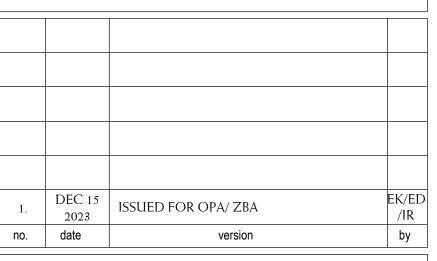








(3)-	SHRUB PLANTING DETAIL	NTS
	TYPICAL INSTALLATION	ABAL P301-121217



All information hereon to be checked and verified at the site and any discrepancies must be reported to and clarified by the landscape architect before commencing work. All drawings, specifications, details, digital information, etc., prepared by the landscape architect are instruments of service and as such are his property and must be returned at his request.



A L E X A N D E R B U D R E V I C S

& A S S O C I A T E S L I M I T E D
L A N D S C A P E A R C H I T E C T S

895 Don Mills Road, Second Tower, Suite 212
Toronto, Ontario, Canada, M3C 1W3

www.budrevics.com

project

CHALKWELL CLOSE

STREET NAME MISSISSAUGA, ONTARIO

DUNPAR DEVELOPMENTS

drawing

## LANDSCAPE DETAILS

LANDSCALE DETAILS		
date OCTOBER 19, 2023	drawn HH	
scale* AS SHOWN	file 3695 D1 V1-231215	
direction	project no.	
	3695	
	sheet no.	
	D-1	